

Al Ain City Municipality 46 years of experience in Mapping & GIS

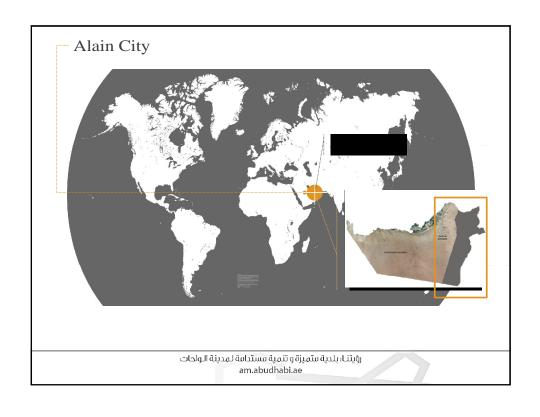
Nasser Mohammed Abdullah Al Ain Spatial Data Directorate 2014

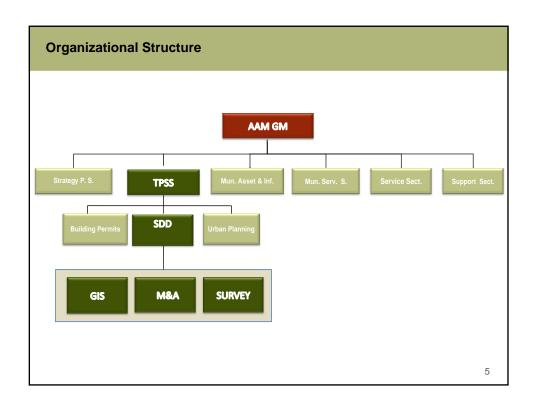
Topics

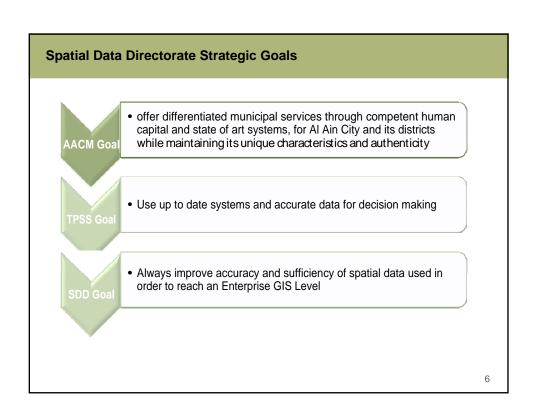
■ Main Contents

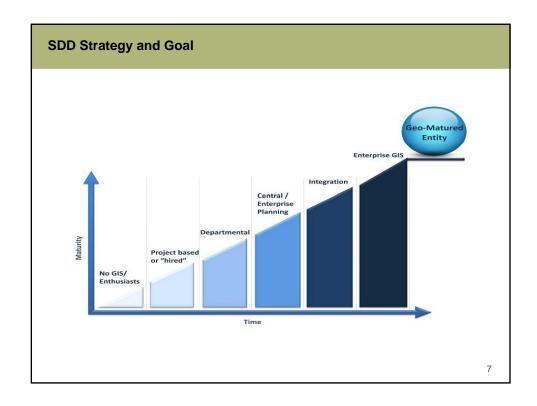
- Strategy and Goals
 - AACM Organizational Chart
 - SDD Goals
 - Enterprise GIS Implementation
- Technology and Tools
 - Updating Processes
 - Systems Integration
- Systems and Roles
- Gallery and Tours

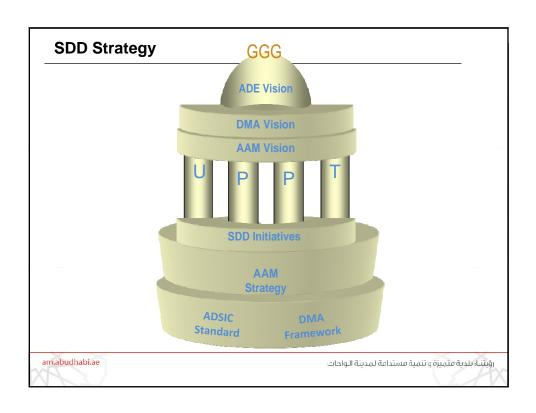




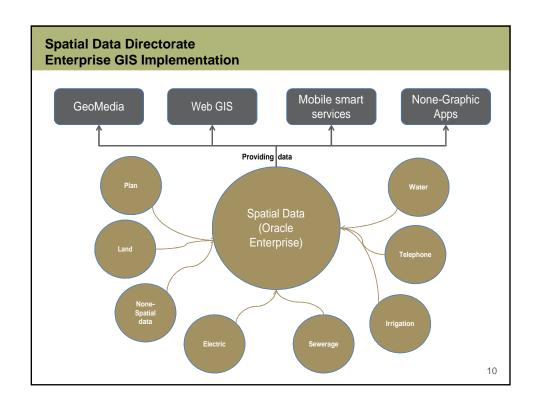




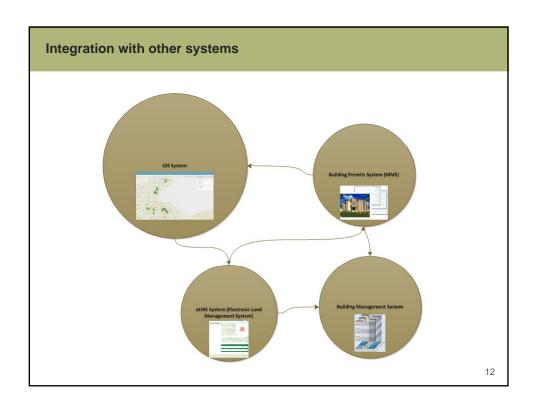





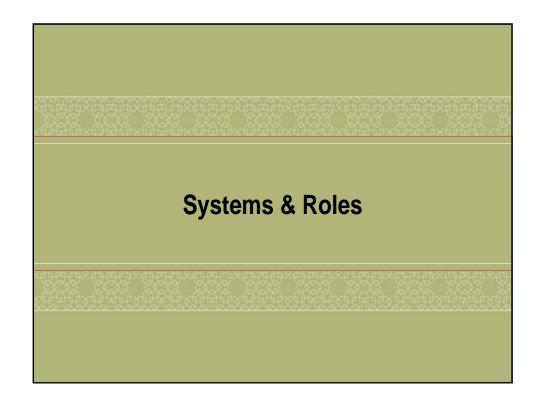


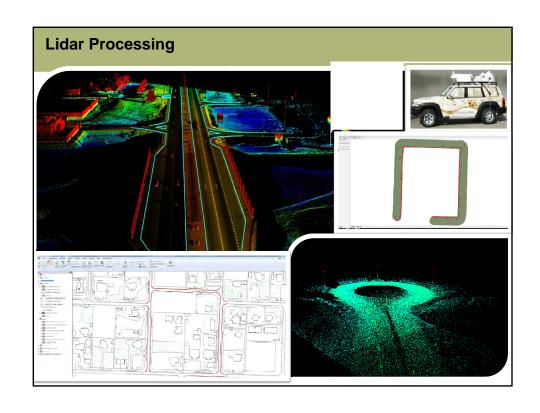


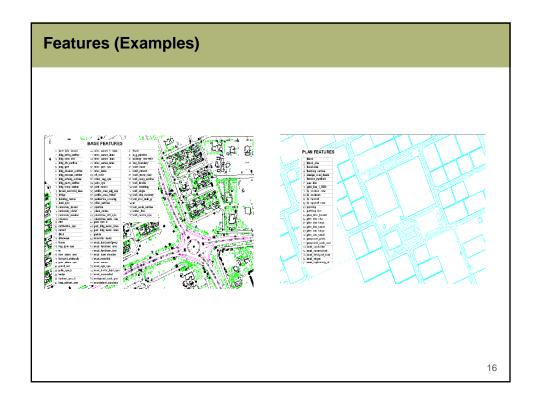


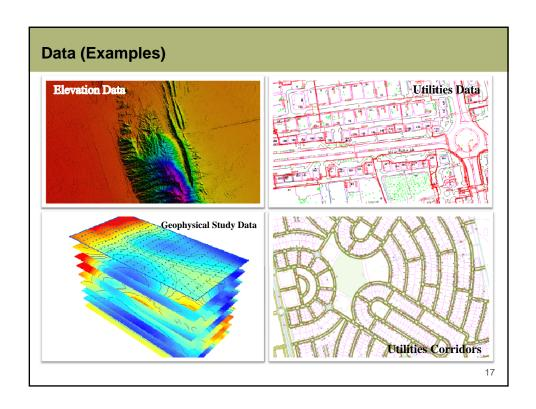


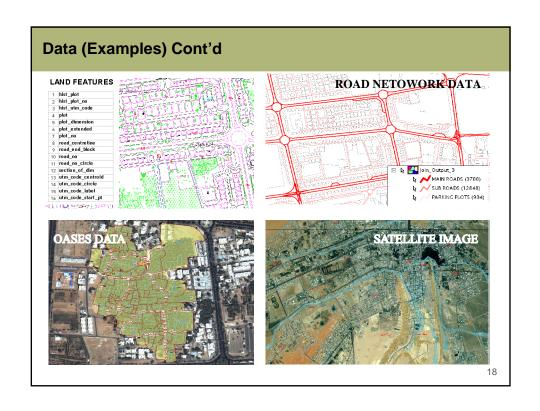


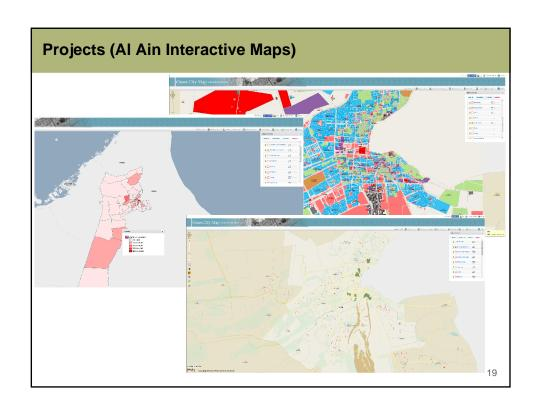


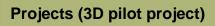













- Pilot Project Selected: Civic center
- Software Used: Skyline






Data used: Base Map + orthophoto

20



















Thank you for your attention